

# <u>SDG 11</u>

# Sustainable Development Goals

# 11.4.7

### **DEPARTMENT OF ARCHITECTURE**

LAHORE COLLEGE FOR WOMEN, UNIVERISTY, LAHORE



# Architectural Studio VIII

## SEMESTER VIII

## SESSION 2016- 2021

## **DEPARTMENT OF ARCHITECTURE**

### LAHORE COLLEGE FOR WOMEN, UNIVERISTY, LAHORE





### **COURSE INTRODUCTION**

### **COURSE CONTENTS:**

The course content based on understanding knowledge of contemporary urban transformation processes and context-based design methods. It tends to analyze, comprehend, and design intricate urban environments. The insights gained are expressed through visionary and strategic thinking, concept development, and the design of urban spaces. The studio seek to provide a comprehensive package linking urban design, theory, research and practice. The main focus is given on Spatial planning system, Knowledge of contemporary ideas of shaping space in cities, Identify principles of formulating local zoning plans for advanced urban complexes using the applicable notation. Knowledge which takes into consideration the interdisciplinary character of circumstances of urban planning.

### **COURSE SYNOPSIS:**

The well explicit application of theories in design are formulated as projects for students of Architectural Design Studio VIII to transform the literal and projected meanings of theoretical concepts into design practice. The foci of studio comprises complex, creative, exploratory and advanced design assignments in background of national as well as international practices. An integrated emphasis is built through comprehensive layout of architectural design assignments. The design projects in Studio VIII correspond to urban development, planning and design. Experimenting with different solutions using knowledge of architectural theories and contemporary concepts to a high level of practicality is taught to students. A thorough sense of urban realm, exchange of intra-city resources and sustainability is developed in students' architectural design capability; that the students learn through various instruments of applied and basic research.



### **COURSE INTRODUCTION**

### COURSE LEARNING OUTCOMES:

The projects assignments are based on contemporary urban themes such as design and densification of urban nodes and quarters, revitalization of former theories, and sustainable transformation of our city landscape. The students gain an advanced understanding on the inner logic of urban design and practical experience. This enables them to tackle complex urban challenges, and to synthesize their knowledge into a design project at the interface between planning, architecture and landscape architecture. The students are assigned to develop complex urban design and architectural projects, by critically reflecting and integrating relevant design criteria such as heritage, mobility, public space, landscape, morphology, density, building typology, materiality.

### • GRADING POLICY:

| TERM<br>CLASS ASSESMENT 30 % |          |                     | FINAL TERM<br>EVALUATION 70% |               |      |      | TOTAL      |     |
|------------------------------|----------|---------------------|------------------------------|---------------|------|------|------------|-----|
| TEST 1                       |          | TEST                | 2                            | FINALS        |      |      | ATTENDANCE |     |
| Marks 15                     |          | Marks 15            |                              | Marks 65      |      |      |            |     |
| Class<br>Discussion          | Test     | Class<br>Discussion | Test                         | Final Project | Jury | Viva | Marks 05   | 100 |
| Marks 05                     | Marks 10 | Marks 05            | Marks 10                     | 40            | 25   | -    |            |     |



## **COURSE INSTRUCTOR**

| Name                  | Email Id                  |
|-----------------------|---------------------------|
| AR. YASMEEN ABID MAAN | yasmeen.abid@lcwu.edu.pk  |
| AR. ASIM SHAH         | archpk1@yahoo.com         |
| AR. NIDA QANBER       | nida.qanber7223@gmail.com |
| AR. MARYAM JAMIL      | maryamjamil18@yahoo.com   |
| AR. USMAN KAZMI       | kazmiusman6@gmail.com     |



## **PROJECT INTRODUCTION**

# REPLANNNING & REDEVELOPMENT OF GOVERNMENT OFFICERS HOUSING COLONY, WAHDAT ROAD LAHORE



### **PROJECT INTRODUCTION**

### **PLANNNING & RE DEVELOPMENT HOUSING COLONY OF GOVERNMENT OFFICERS WAHDAT COLONY LAHORE**

### **LOCATION:**

The site is in Lahore Wahdat Town is already a Housing Colony for Government Officers Wahdat town Lahore.

## PROJECT OBJECTIVES: nte

**ROJECT OBJECTIVES:** terim Viewersity, Lahore Following objectives should be achieved in the context of een.arch@g housing scheme design: for edu.pk

- Provision of spaces which offer scope for compatible social communal activities adjacent to living areas
- Establishment of sustainable housing community to maximize human well-being and minimize environmental load

'Roof over the head' –is a struggle that millions in Pakistan are still caught with. A viable housing policy is still to be established to appreciate Housing Industry as a social need as well as productive sector of economy. The productivity of design of a Housing Scheme depends on the balance between a range of factors including accessibility, security, safety, privacy, and community interaction, availability of



Jail Road, Lahore – Pakistan. Tel: 042-9203801-09 Fax: 042-9203077

## **PROJECT INTRODUCTION**

#### KEY CONSIDERATIONS, REQUIRED FOR ACHIEVING QUALITY IN DESIGN OF A **HOUSING SCHEME:**

#### LAND USE, LANDSCAPE AND ECOLOGY •

The existing topographical environment of the site should be respected. Earthworks should be minimized, as far as possible, every effort should be made to retain existing trees and vegetation. Indigenous species should be chosen for landscape design of Housing scheme.

SUSTAINABILITY AND ENERGY EFFICIENCY

#### Sustainability in context of a single house/unit/family a. involves:

- Location of a house close to shops, schools, workplaces, and transport nodes i.
- Optimizing the energy performance of the residential unit/building so as to reduce CO2 ii. emissions. (Generalized goal of reducing energy dependency on electricity by 40%)
- Maintenance of High Quality Indoors iii.
- Preferred Use of materials which are sustainable and locally available. iv.
- v.

### b.

- Effectiveness of Design for Future Growth
  Energy Efficiency
  Provision of shading devices in buildings in relation to solar gains, orientation i.
- ii. Orientation of Houses and other Buildings to significantly benefit from day lighting.
- iii. Thermal Insulation should be introduced as an integrated approach at initial stages of design so as to qualify for parameters for an energy efficient design.

### **ARCHITECTURAL DESIGN:**

#### NEED BASED APPROACH: i.

- Access for people with disabilities
- Changing /Varying needs of occupants as per age groups
- Durability and Performance of a Building
- Optimal Use of Infrastructure to avoid Urban Sprawl

#### SOCIALLY RESPONSIBLE APPROACH: i.


- Accommodation type, Support Services and Purpose based Division of spaces determine socially responsible character of a design
- Accessibility and Adaptability as per changing needs of lifetime of users.
- Security, Health and Safety are also key concerns to meet requirements of circulation inclusive of pedestrian, vehicular and service vehicles

#### PRESERVING ENVIRONMENTAL AND CULTURAL HERITAGE i.

The scheme must provide a pleasant living environment to respond appropriately to context of aesthetically pleasing and human in scale. The neighborhood and cultural heritage must also be elaborated in design solution.



### **STUDENT PROJECT 01**



### **REPLANNNING & REDEVELOPMENT OF GOVERNMENT OFFICERS HOUSING** COLONY, WAHDAT ROAD LAHORE



### **STUDENT PROJECT 01**



**REPLANNNING & REDEVELOPMENT OF GOVERNMENT OFFICERS HOUSING** COLONY, WAHDAT ROAD LAHORE



## **STUDENT PROJECT 01**



### **REPLANNNING & REDEVELOPMENT OF GOVERNMENT OFFICERS HOUSING** COLONY, WAHDAT ROAD LAHORE



### **STUDENT PROJECT 01**




### **REPLANNNING & REDEVELOPMENT OF GOVERNMENT OFFICERS HOUSING** COLONY, WAHDAT ROAD LAHORE



Jail Road, Lahore - Pakistan. Tel: 042-9203801-09 Fax: 042-9203077

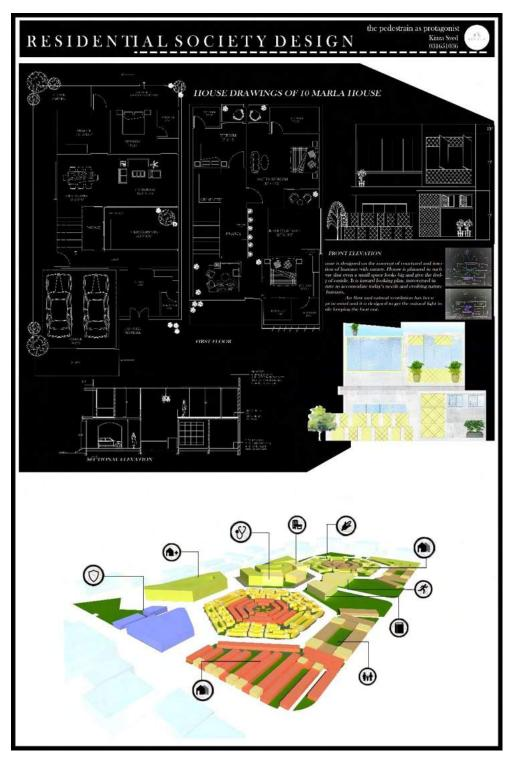
## **STUDENT PROJECT 02**



REPLANNNING & REDEVELOPMENT OF GOVERNMENT OFFICERS HOUSING COLONY, WAHDAT ROAD LAHORE

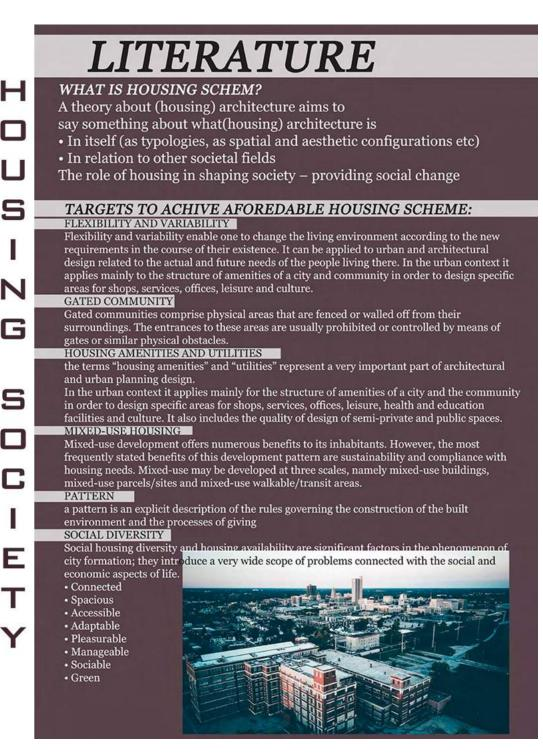


## **STUDENT PROJECT 02**



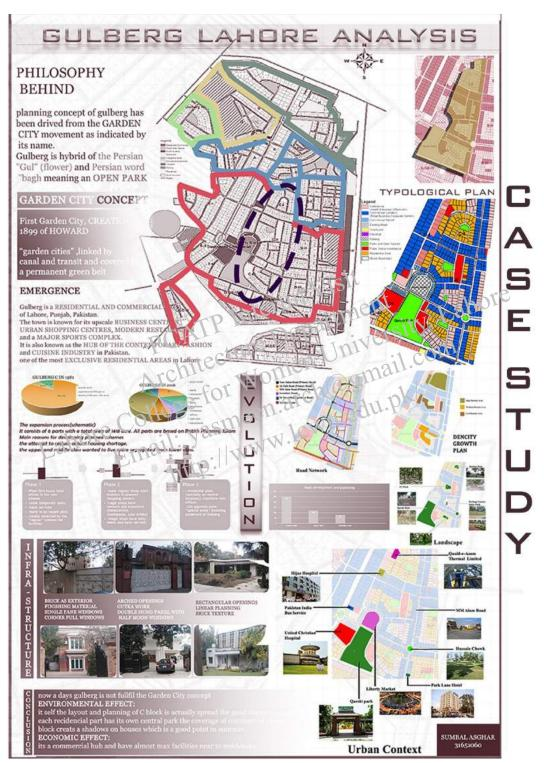
**REPLANNNING & REDEVELOPMENT OF GOVERNMENT OFFICERS HOUSING COLONY, WAHDAT ROAD LAHORE** 

Jail Road, Lahore - Pakistan. Tel: 042-9203801-09 Fax: 042-9203077



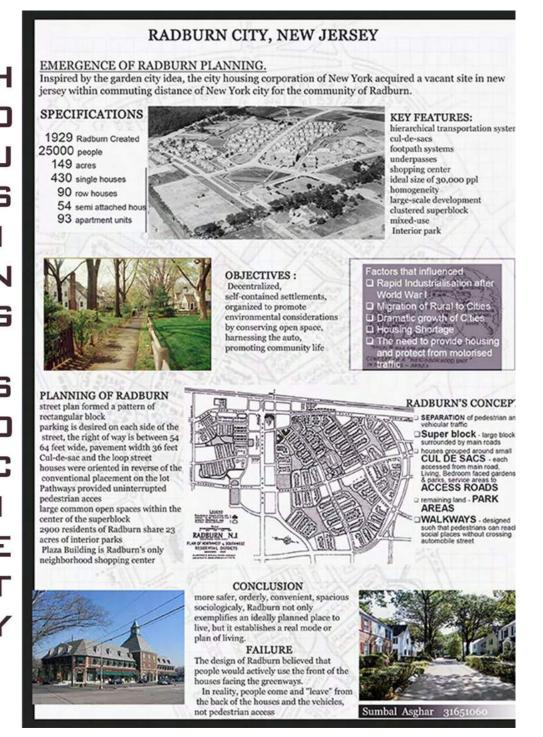


Jail Road, Lahore - Pakistan. Tel: 042-9203801-09 Fax: 042-9203077





Jail Road, Lahore - Pakistan. Tel: 042-9203801-09 Fax: 042-9203077





Jail Road, Lahore - Pakistan. Tel: 042-9203801-09 Fax: 042-9203077

### SITE ANALYSIS

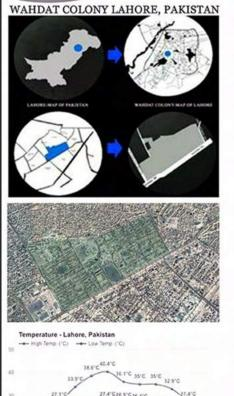
WAHDAT COLONY LAHORE WAS A DEVELOPED IN 1970'S ON 2403 KANAL OF GOVERNMENT LAND.

THE DEVELOPMENT PROVIDES HOUSING TO APP-ROXIMATELY 1800 FAMILIES OF GOVERNMENT EM-PLOYESS OF SCALE 17 AND BELOW.

MOST OF THE HOUSES ARE SINGLE STORY .

WAHDAT COLONY IS A LOW DENSITY RESIDENTIAL AREA THAT LACKS MODERN AMENITIES ,WHICH ARE NECESSARY FOR MODERN LIFSTYLE.

#### LOCATION:



Apr May Jun Jul

Feb Mar

Aug Sep Oct Nov Dec

### URBAN CONTEXT



RESIDENCIAL COMMUNITIES (clifton colony, combo colony, new garden town ,rehmanpura)

COMMERCIAL HUB

- HOSPITAL (fatima memorial , anmol)
- PUNJAB UNIVERSITY , UNIQE SCHOOL, UNIQE COLLEGE,
- 🛛 GHAZALI PARK, ALI PARK



### Total site area

- Site Dimension 4580' \* 3215'
- Total Site Area 300 acre
- Total Site Area 2403 kanal
- Total Site Area 10,836,000 sqft

#### Utilities

- Infrastructure
- Electricity
- Water supply
- Gas supply

#### JURISDICTION

OWNER LEGAL: Govt of Pakistan Lahore development Area.

SITE ACCESSIBILITY

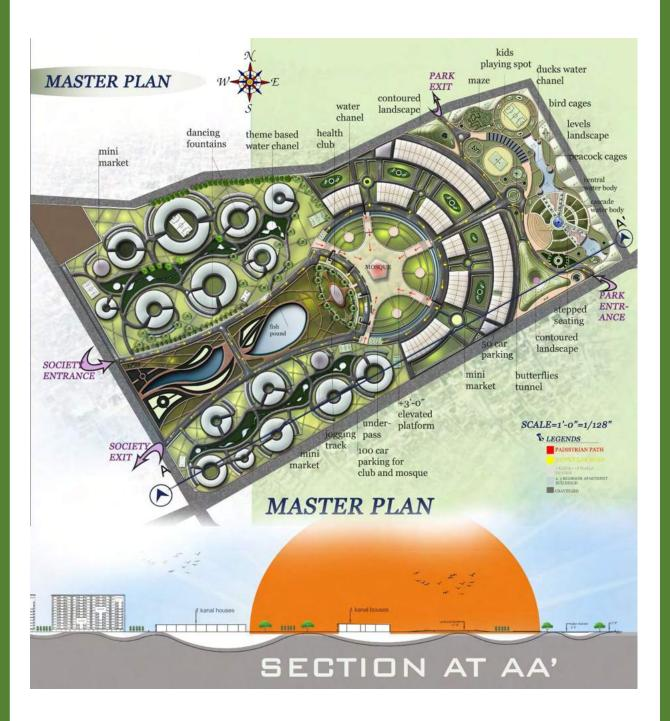
THE SITE IS ACCESS BY:

PADISTRIAN


PRIVATE VEHICALES

PUBLIC TRASPORT ONLY ACCESSED AT WAHADAT ROAL

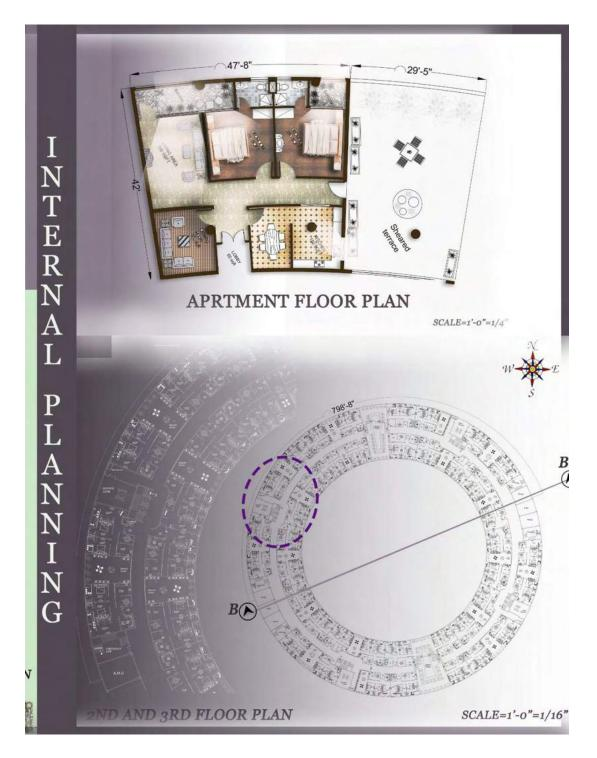




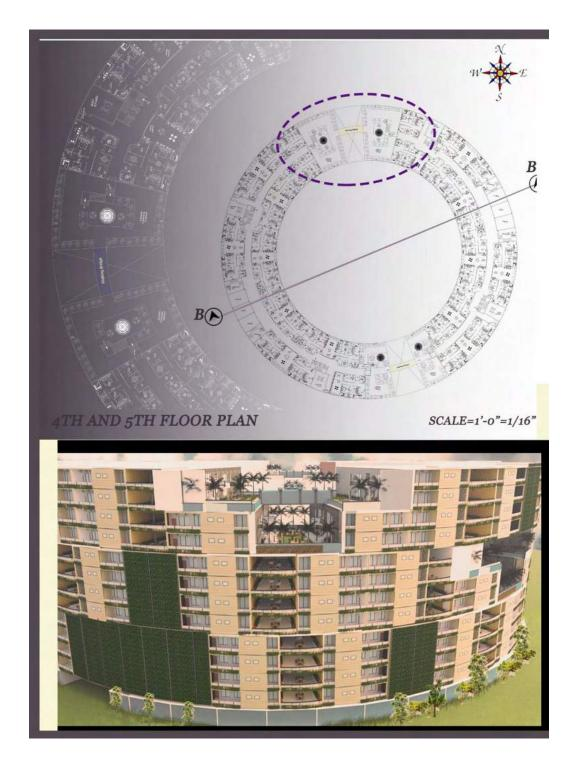









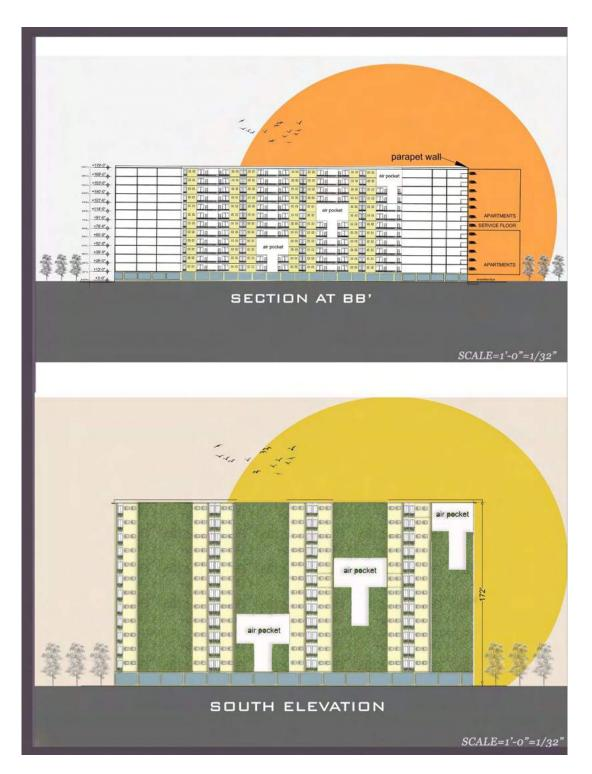



















# Architectural Studio VI

## SEMESTER VI

## SESSION 2017-2022

## **DEPARTMENT OF ARCHITECTURE**

### LAHORE COLLEGE FOR WOMEN, UNIVERISTY, LAHORE





## **COURSE INTRODUCTION**

### **COURSE CONTENTS:**

The studio course is delivered through a combination of inspirational lectures and hands on individual project based discussions to refine the assigned design projects. In addition to talks on intelligent energy-efficient buildings and their services, students will be introduced to structural, electrical and public health design along with fire escapes, placement of central vertical movement core and types of lifts in public buildings, as knowledge of execution is also at par with design in any project. Significance of participatory roles in professional practice as architects for coordination in a project is also indicated in this course.

### **COURSE SYNOPSIS:**

Architectural Design Studio –VI is furnished as a course to provide relevant learning forums for students to put theoretical concepts of the curriculum into practice. This course introduces students to complex, creative, exploratory and advanced design problems that remains their focus throughout the semester. Projects vary but often address and involve the integration of space, form, structure, function and materials. Relativity of humans as occupants in relationship to program and function are considered in detail. Such studio projects are expected to be comprehensive in their development and execution. Students are often given particular requirements to incorporate into their scenario, such as sustainability requirements or occupation restrictions.



### **COURSE INTRODUCTION**

### COURSE LEARNING OUTCOMES:

The main objective of this Studio course is to enhance the conceptual design development in the Students about mid-rise structures and their multipurpose use in the specified context. Role of weather, locality, social life of the people, available resources, orientation, noise level in the given area, horizontal and vertical cues of the site and available building materials while designing the given building. After successful completion of the projects, students would be able to; Comprehend the contextual site analysis, conceptually develop and implement the design, generate the form with respect to function of the building. They will be able to chalk out the building requirements and services, with respect to orientation of the site. Moreover the understanding of horizontal and vertical circulation systems within the high rise structure, will be heightened in manual as well as software based presentations.

| TERM<br>CLASS ASSESMENT 30 % |          |                     | FINAL TERM<br>EVALUATION 70% |               |      |      | TOTAL      |     |
|------------------------------|----------|---------------------|------------------------------|---------------|------|------|------------|-----|
| TEST 1                       |          | TEST                | 2                            | FINALS        |      |      | ATTENDANCE |     |
| Marks 15                     |          | Marks 15            |                              | Marks 65      |      |      |            |     |
| Class<br>Discussion          | Test     | Class<br>Discussion | Test                         | Final Project | Jury | Viva | Marks 05   | 100 |
| Marks 05                     | Marks 10 | Marks 05            | Marks 10                     | 40            | 25   | -    |            |     |

### **GRADING POLICY**:



## **COURSE INSTRUCTOR**

| Name               | Email Id                   |  |  |  |
|--------------------|----------------------------|--|--|--|
| AR. BEENISH HASSAN | darius_80@hotmail.com      |  |  |  |
| AR. KHIZRA SHAHZAD | Khizra.shahzad@lcwu.edu.pk |  |  |  |



## PROJECT INTRODUCTION

### Project #1

### **Mixed Use Building**

Mixed-use development includes a building or a substantial urban community which combine commercial, cultural and residential usage in a dense area. Creating mixed-use communities allow people to live, shop and work in the same locality offer numerous economic and social benefits.



## PROJECT INTRODUCTION

Project # 2

### 4 Star+ Hotel

The role of the hotel industry stems from a long history and development in the field of hospitality provision. In many countries hotels have evolved as extensions of domestic hospitality; though typically they are more often larger establishments (particularly in developed countries) Industry groups in different countries may define a hotel in different ways.

A typical definition might be:

"A hotel is an establishment providing paid accommodation."



Jail Road, Lahore - Pakistan. Tel: 042-9203801-09 Fax: 042-9203077

Calibra H

1905 F

#### HIGH-RISE BUILDING

#### INTRODUCTION:

ie538 or a building of initiative indight three, 15-158 flows, 1 in the Life, the National Star Parised too, Astro-And in cases

ighter's han ("Short 23 sourced or "T sharten. White hadding organization comparisons and effective and a similar periods a leady-room on a building that is no bases 7% best 323 with all .

or policies i men

DESIGN CHALLENGES: MATERIALS, to constant simplifies from sectorized systems of right to be buildings page systems indexed conserver and don't while work in manipe winters TVAC systems from Right Ingenomenal Support S and climation

#### HISTORY:

d to make nan, madad ap to renor more dominate specificly oring 200 state. The createrial, Torers of Roleges in dy sendered between 30 and 100 at a task for largest


#### and a back in a low to a first deal of the

MIXED-USE BUILDING: Type that blanch needlening, commer- Residented opertor call, roltand, increasional, or uncertain. Retail contrasts into one space. Where these Offices functions are to make daptic physically the party wall and distributably integrated, said pro-Charton or fire

NEED FOR MIXED-USE HIGH RISE BUILDINGS.

cacity of baid increasing Antance for business and readers of cross-and growth ebailings of advancement amount an intracted systems using for publicity to school writing rational agaits and well pressing

#### VOLUTION OF STRUCTURAL SYSTEM:



#### **ENERTS**

now and density many affinitials because they are by to well table singlehorshoods shaved classes between homeing, weekplaces, total busiteness, and when at a fi

ener access to hear's healthy book.

ne compact development respectively found of the sector. The sector of places", community Maching

#### **ADVANTAGES**

He space and and

t floors are relatively on or airs and proper store seninght the buildings are a briest option for the kins of a group building abort they are in to also send provide more worker area to result with pands.

#### DISADWANTAGES:

bear wind forces and setunic forces.

problem of oscillation, sometimes resulting in crediting of window pance the foundations of very tall buildings with smaller construction is land are under tremendous load and failing of seil may lead to collapse of the building.



difficulty in maintenance.





#### Will, through gates in every entrance of multity? In-

Only one conduct moving camera time feet distance can be contive sight vision comerce, 16 days backup data Corend 20 Deterior Dataset and 22 and a Unter collection at all by deep the tighting tack Buceness, and Buseness; it have who is imposed to the tack speakler, it is way then who is imposed to the tack speakler, is is way then who is imposed to take the glass weight optically but is all bases. All other provide this remain file contriguides the tack and the single speakless are emissive the four first high range such area are emissive to be four in the high range such area are emissive the four first high range such area are emissive to be four the high range such area are emissive the four first high range such area are emissive the four first high range such area are emissive the four first high range such area are emissive the four first high range such area are emissive the four first high range such area are the four the first set of the four the four first high range such area are the four the four the first set of the first set of the four the four first high range such area are the four the first set of the four the four the four the first set of the four the four the four the four the first set of the four the four the four the first set of the four the four the four the four the first set of the four the centratic of mixed with water to make been to

#### GENERATORS AND ABU UNIT:

is care of build abadding the backup generation are used. There are a generation, a of them of a care KVDs and one to control (KDs, which are it bears next) er installed at the tool log-Generature and cooled down by providing two

Nolding has their contribution of a state of the set of is reduciated by the hole of a cooling powers. Room of AHU has a operator paids and nariable begavier devices. Clear height of era in all and demonstration is party the chiller is placed in by




Entrances should be separate for agent as Life should be reperated, reposite lift he shapping real and described lifts for effices and spartments. Water sprinkle, setwhe senace and plants of



the least

with Hill you

調



CONCLUSION

There is access of citerpency enits on each floor fer series There is no opticable strokets in contrastricted and residential asserts

There should be automatic sprinkles are overy sover rider well et

ARCHITECT, Nama Ali Dala TOTAL BERGHT, DO FAR

NO. OF FLOORS IN NO. OF EASEMENTS 3

· COLUMN SOL T-P

Self-comparising in a historication will distribution areas Composite construct orbital shell beauto structural system.

SOLAR SYSTEM AND HOT WATER SYSTEM-

Blass well distributed areas for every functions. Control care ryman with activities in contex d and Rr. Real maintained services of the entragalating and security.

The salar cyterian in initialied on the read top Kin builting within which we also id 140 and panels to stabled on worktop. Where use three storage tasks for hot water-

TOTAL COVERSD AREA: et MISSOFT

INSTRUCTORE OF EXCADE INSTRUCTION

TYPE OF STRUCTURE Column hears revi-HOUSED STRUCTURE RATIONALIST



end on the River II to will ground water at the end of the street sent to

| older gelande opperted intels<br>PLANC<br>E D'A D' | 1        | 1000            |
|--|----------|-----------------|
| COMPAREMENTS OF MILLION  | 1000     | ( Delta del del |
| Provident and                                      | 10004    | MALLING-TH      |
| CONTRACTOR & BIOCO   |          | STOUGH-D        |
|  | () Dates | S GRAMMERSKE    |
| CONTRACT PROPERTY AND  | 2-0-10   | in marine       |

#### FLEWARDON-

and about ùłi. 11119

#### SECTION ANOXEMETRIC --백말 Cell ---H-10 1 - - - - 0 SECTION ---24 a 10 THE P

SKEICH:



Lingthen: Notherhaute City: Anestedam ARCHITECT, MVRD4 YEAR INTERACT Budget, tautos,oon Surface, 16000 m<sup>2</sup> clases Ralio Vactgoed, Dwycht NI, and De Principal.

reflices-and all

OR DRYRHES

interview mail

.Y. Annaoslan, the Setherinth Status Reduct Propage Plant an Internal Terms Auchiecter, Honday, Micel or

CONCEPT:

It is a block of fata and offices of high density, which wave ident on a control colcipclodes.

and in provide the state part of the idea of and tag off

The space and down not they to a functional discrimina but extends vertically Densingle the finance to bend and field like concerner states. When ideas is: a stary beyond, while is superiorscod with the plane for finands was not cheighted as a well but at an expression, of the chart.

The heading to proceed with three holes that were study in volume. Dealty a displa white the other teen are send public spaces for stores of the complex.

### IRRIEF:

Noders is a 10-worky building with (it easies with out 110 long) A mission program of 157 builds (for crut of his sole), officers, weak up enconcertal spaces and public spaces had to be according in a 26 m deep and 1.00 m long and ten-sizer high others envelope Its order to according block for process in time, a series of solgh bourbooks

and & so 12 agents to entry where conserved.

Biodo el que tore as oficit sur ocal a corridor, a garder, e gallery bal. EACADE

The building is taken up-over the other

Externally, is reactified a stack of objecting costfailurs, with a nation of different col

in crysting stripts across the heads



#### **CONCLUSION**

At a result, as Lacopychid sequen or of agent public source appeared, the teries on our ride one can walk via slits and cottidety to galletias or the other sky and higher ex-

Contracting all the bourse with the hall, the public belows, the b Establishing a set und garden, the lifeting Monorana and toy rephange, a three-diprovinsi negliberbood nunciatura.

Electron container of houses, headly interpreting the successful phatoses Adding a test contary of houses in the adjacent sets, and orth contary often One of the bindu centers a minimum, pushed solidar of the volume.

The clean has been beint through the volu-

It counties a public plaza with a patorentic view over the treet

### PROJECT: MIXED USE BUILDING HIGH RISE STRUCTURE

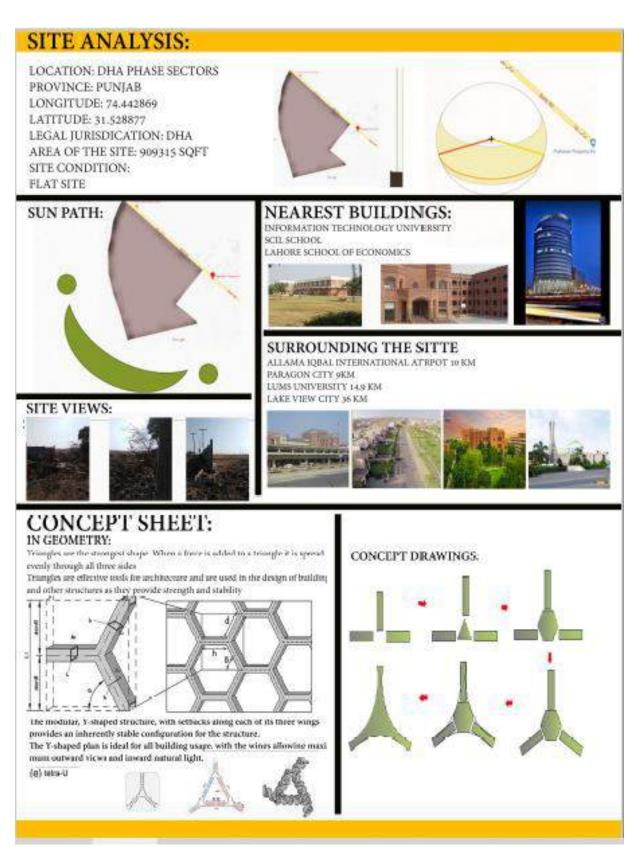
### DEPARTMENT OF ARCHITECTURE



SPACES CAN BE PROVIDED.

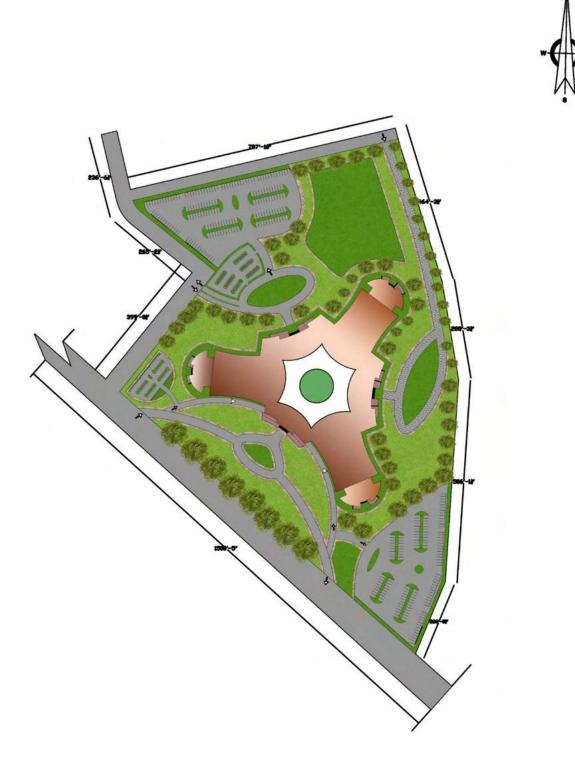
its constrained of iconcents contains malls of all





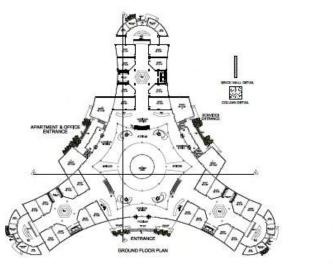
**PROJECT: MIXED USE BUILDING HIGH RISE STRUCTURE** 

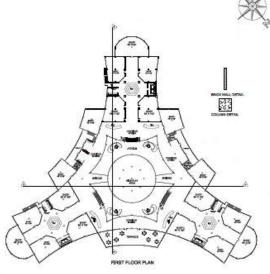


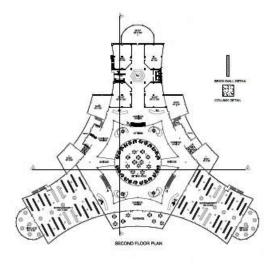


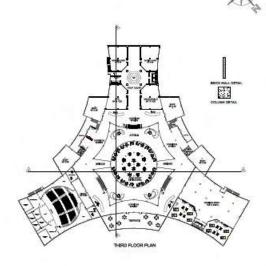
**PROJECT: MIXED USE BUILDING HIGH RISE STRUCTURE** 





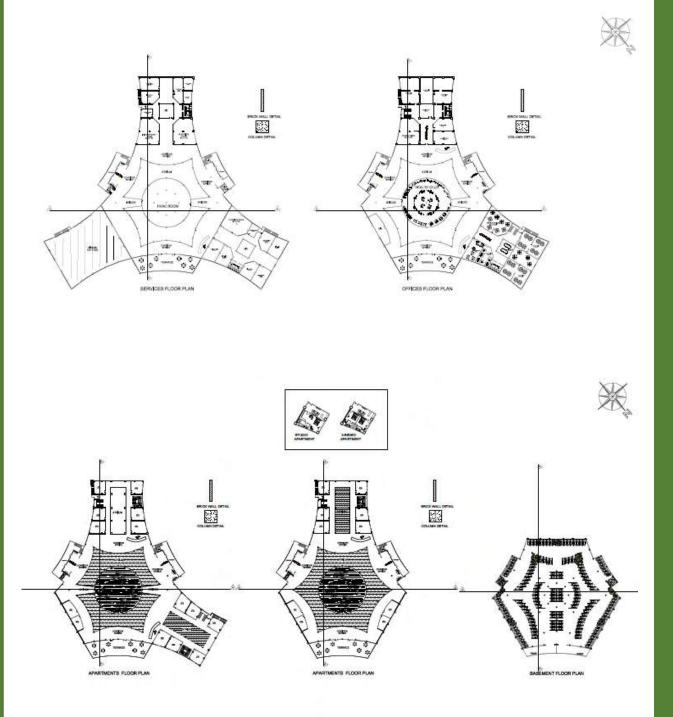






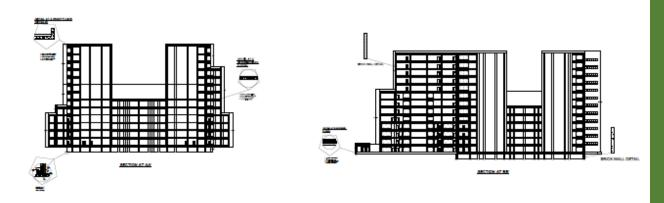
**PROJECT: MIXED USE BUILDING HIGH RISE STRUCTURE** 

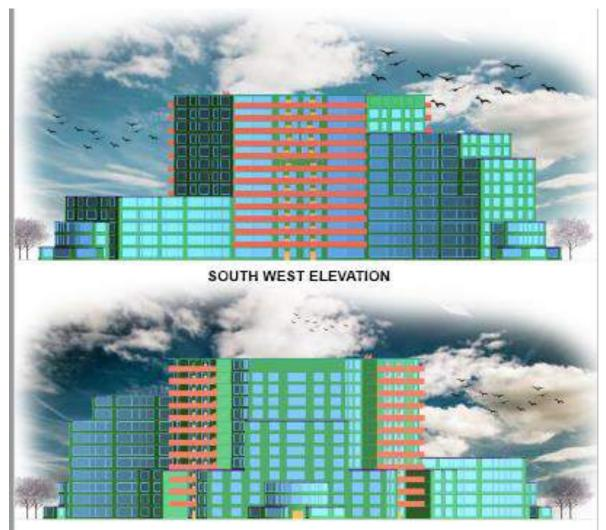




**PROJECT: MIXED USE BUILDING HIGH RISE STRUCTURE** 







NORTH EAST ELEVATION

#### **PROJECT: MIXED USE BUILDING HIGH RISE STRUCTURE**





#### NORTH WEST ELEVATION

# **BIRD EYE VIEW**

#### **PROJECT: MIXED USE BUILDING HIGH RISE STRUCTURE**



SITE

MACRO LEVEL

۵

23 MIN

LAHORE CANTT. RAILWAY STATION 22 MIN

MESSO LEVEL

MICRO LEVEL

LEGAL JUNCTION: DHA LAHORE FEATURE: GREEN AREA AT NORTH

TOPOGRAPHY: FLAT/NO CONTOURS

SOIL CAPACITY:0.5TSF TO 1.25 TSF

SURROUNDING: AT NORTH

GULDASHT TOWN, HOUSES AT WEST-SOUTH ASKARI-X-

AT SOUTH MAIN RING-ROAD AT EAST RESIDENTIAL AREA

ANAL

Y S

AVERAGE TEMP: SUMMMERS: 33.9 °C / WINT MINIMUM TEMP: -1°C MAXIMUM TEMP: 50.33

LAND

LOCATION GULDASHT TOWN, AMJAD CHAUHDRY ROAD, CITY/PROVINCE/COUNTRY:LAHORE PUNJAB PAKISTAN

LATITUDE: 31°32'27.5'N / LONGITUDE: 74°25'20.3"E ALTITUDE: (709 FT) ANNUAL RAINFALL: 23.9 INCH

#### Lahore College for Women University

Jail Road, Lahore - Pakistan. Tel: 042-9203801-09 Fax: 042-9203077

AREA:707557.7 SQFT

WINTER5: 12.3 50.33 °C

HALL OF LANORE

ALLAMA IQUAL

111

1

Ш

MARKS

YE!

TRAFFIC FLOW

10日

Ψ.

SURROUNDING

#### PROJECT



#### INTRODUCTION

A HOTEL IS AN ESTABLISHMENT THAT PROVIDES PAID LODGING ON A SHORT-TERM BASIS.HOTEL IS LARGER THAN A MOTEL

#### CLASSCIFICATION

1.BY THE SIZE OF ROOM UNDER 200 ROOMS 200-399 ROOMS 400-700 ROOMS

MORE THAN 700 ROOMS 2.TARGET MARKET URBAN HOTEL SUBURBAN HOTEL :MULTI-BRANDED HOTEL MIXED-USE HOTEL RESORT HOTEL



SERVICE HOTEL

FULLY DESIGNED EXPENSIVE FACILITIES EXPERIENCE VIEWS FOR WEALTHY PEOPLE

TOTAL AREA

OF HOTEL

CONFERENCE CENTERS 4. OWNER SHIP/ AFFILIATION INDEPENDENT / SINGLE OWNER

#### CHAIN HOTEL RANKING

CONVENTION HOTEL

SELFSERVICE/VERI 2 STAR HOTEL 12-4 STORIES HIGH AFFORDABLE ATTRECTION CONVENIENT TRANSPORT FURNISHED CLEAN/ BASIC

7 STAR HOTEL MORE LUXURIOUS MORE LUXURIOUS MORE LUXURIOUS MORE LUXURIOUS 3 STAR HOTEL 3 STAR HOTEL AVERAGE QUILITYSERVICE ICLEAN DESIGN RECEPTION ISERVES SNACK BAR NOT DINNING

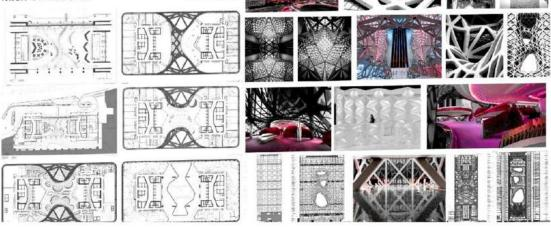
#### REQUIRMENTS

-LOBBY -SEATING -RETAIL AREA -FUNCTION SPACES -RECREATION SPACES -RECEPTION CIRCULATION -GUEST ROOMS

-BACK OF YHE HOUSE

#### Morpheus Hotel (CASE STUDY)

LOCATION:MACAOESTR MORPHEUS,CITY OF DREAM ARCHITECT ZAHA HADID ARCHITECT AREA 147860.0 M2 AREA 2018 ARCHITECT ZAHA AREA 147860.0 M2

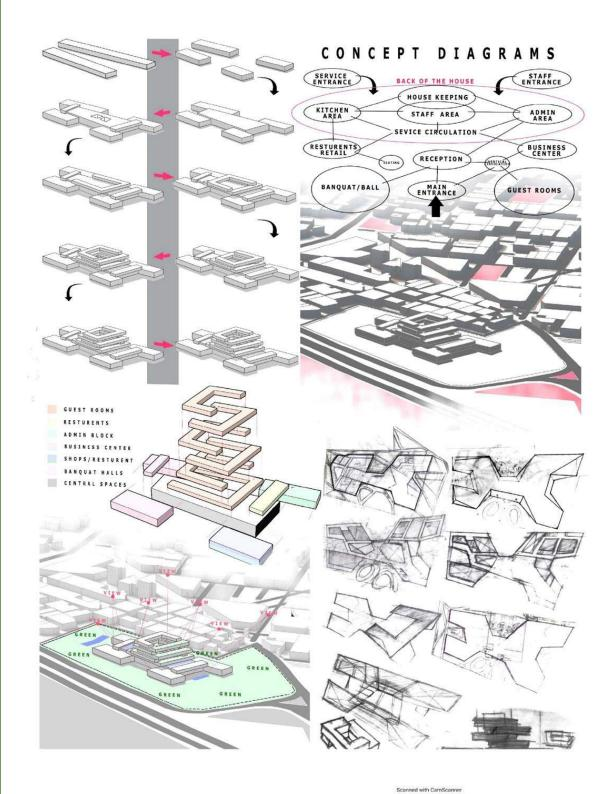


#### PROJECT: 4 STAR + HOTEL

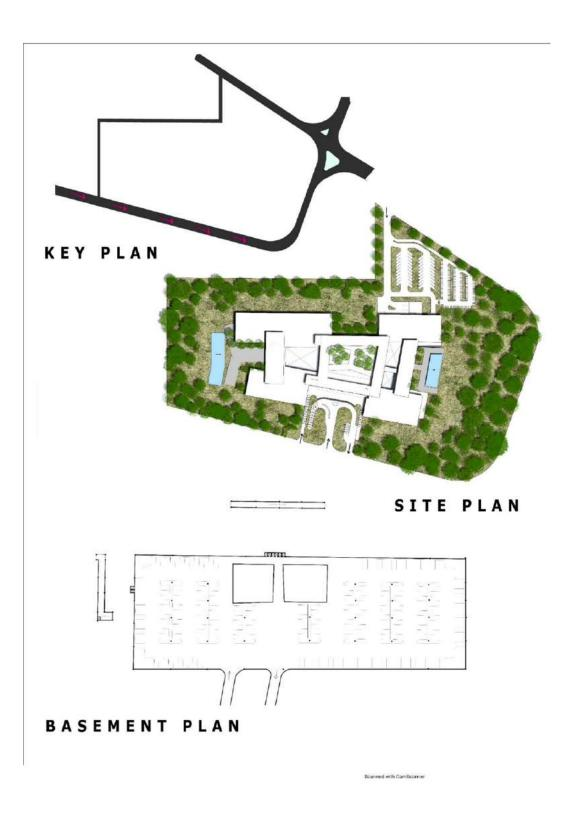
#### DEPARTMENT OF ARCHITECTURE

Scanned with CamScanner

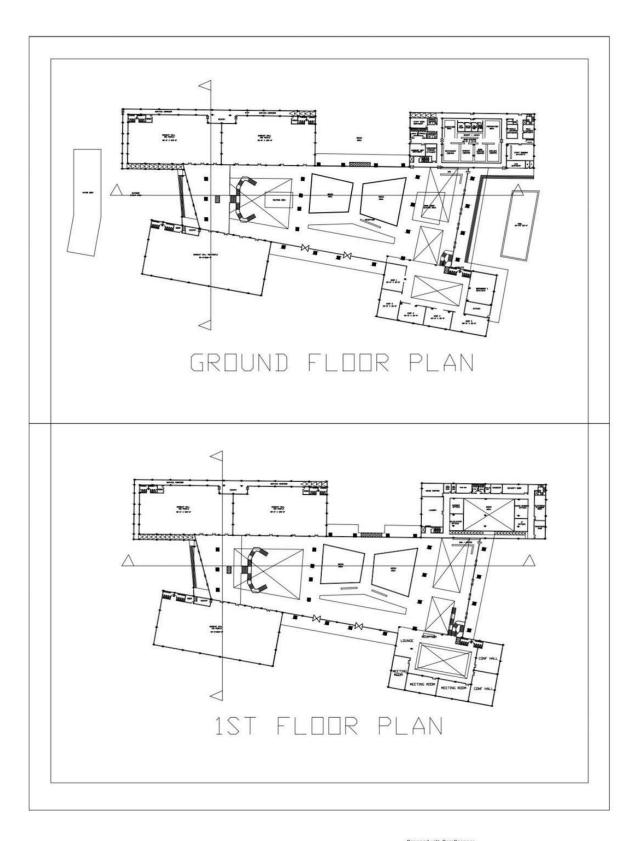




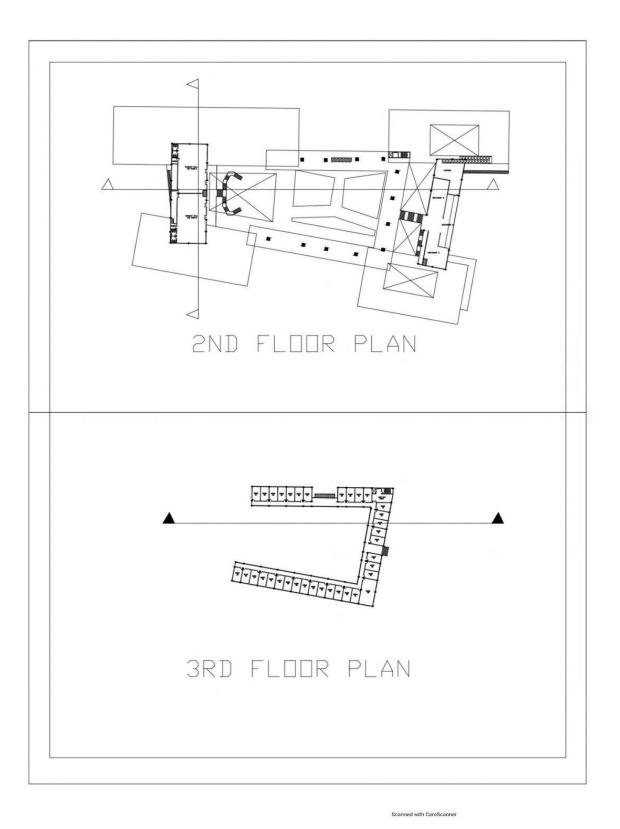




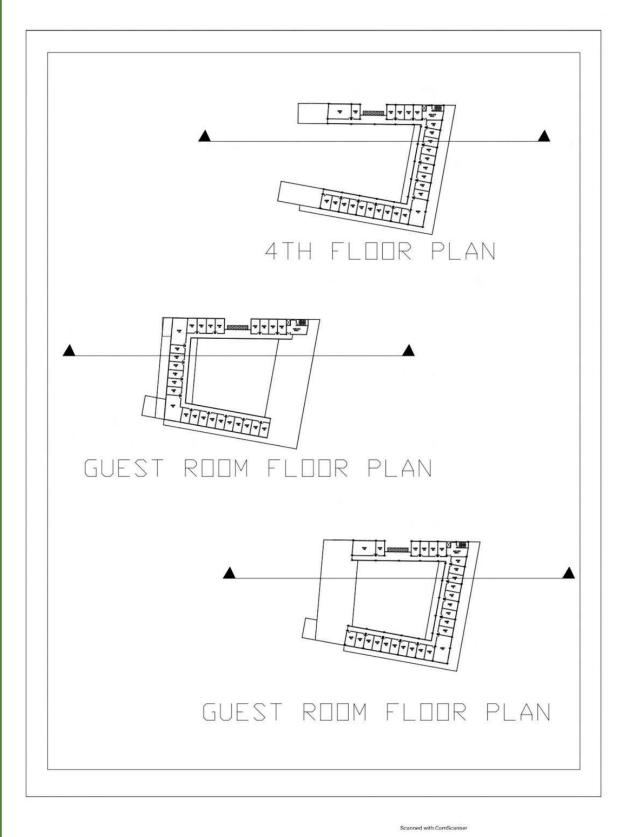




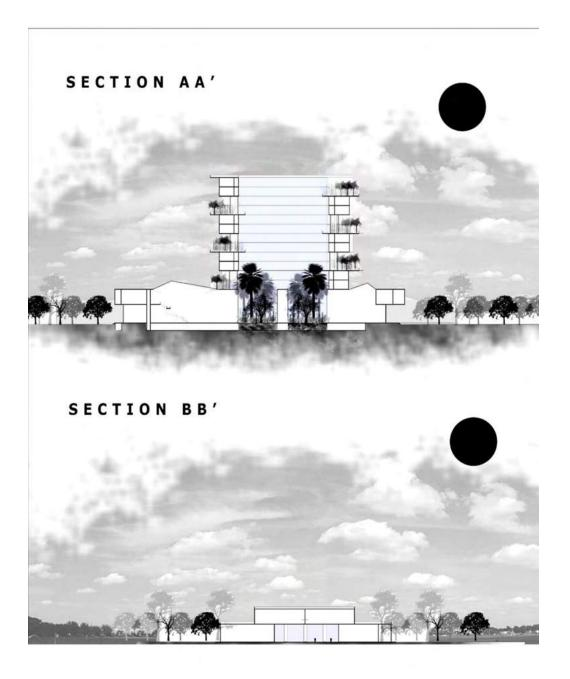












**DEPARTMENT OF ARCHITECTURE** 

with CamSe











# <u>SDG 11</u>

# Sustainable Development Goals

# 11.4.8

# **DEPARTMENT OF ARCHITECTURE**

LAHORE COLLEGE FOR WOMEN, UNIVERISTY, LAHORE



# Arch-453 Sustainable Architecture -I

### **SEMESTER-VIII**

## **SESSION 2016-2021**





# **COURSE INTRODUCTION**

#### **COURSE CONTENTS:**

The course requires the practice to be categorized into two sections: The theoretical portion for comprehensive learning and the practical application of the studied material into projects or practical assignments. The course is designed to focus on the understanding of sustainability, its three main areas i.e. social, economic and environmental concerns, highlighting the issues in the way of sustainable design globally and with reference of Pakistan, and various passive design strategies through which the purpose of sustainable environments may be fulfilled. Thus, the course will investigate the on-going sustainable problems, climate change, behavioural change, sustainable values, and the role of passive design elements in these parameters.

#### **COURSE SYNOPSIS:**

This course is to familiarize the students with global problems emerging from the overall climate change, the steps or strategies that can at least create some resistance to the impacts of increased carbon footprints of the built spaces, the role of passive design strategies that needs to be considered while designing any building and the steps that can be taken to improve the Indoor Air Quality (IAQ) of the already built structures. The hybrid of both active and passive designs, their needs and the challenges in designing a building is a critical portion of the course. The other important systems in the course, for achieving the sustainable environment are Rain Water Harvesting and Waste management systems.



## **COURSE INTRODUCTION**

#### **COURSE LEARNING OUTCOMES**

1. The main objective is to enable students to the realization of human beings about the impacts of lifestyle and architectural styles on the natural environments and why this subject needs urgent attention of field experts and policy makers. 2. The understanding of challenges in achieving the environmental, social and economic sustainability across the globe and within the country. 3. To develop the idea of root causes of the whole disturbance in the climate changes; the carbon emissions and the carbon footprints of the built structures in specific. 4. To make students capable to give the passive design techniques a thought while designing an academic project or infield practice. 5. The importance of building envelope in deciding the impacts of any building on environment in the next 100 years of its construction. 6. The detailed analysis of various design strategies; landscape, wall treatments, roof, openings: doors/windows, infiltration etc. and their effects on the indoor temperature and environments. 7. To create a better understanding of the dynamics of natural ventilation in the buildings, its considerations, impacts and role in maintaining an improved IAQ. 9. The hybrid technology of sustainability and the understanding its importance in comfortable indoors. 10. The analysis of various systems that can contribute in sustainability on a society level i.e. Rain Water Harvesting, Grey Water Reuse and Waste Reduction Management and its 3 R's.



Lahore College for Women University Jail Road, Lahore – Pakistan. Tel: 042-9203801-09 Fax: 042-9203077

# **COURSE INSTRUCTOR**

| Name               | Email Id                   |
|--------------------|----------------------------|
| AR. FAREENA SHAHID | architectfareena@gmail.com |
| AR. MAHNOOR ASIM   | mahnoorasim88@gmail.com    |



## PROJECT INTRODUCTION

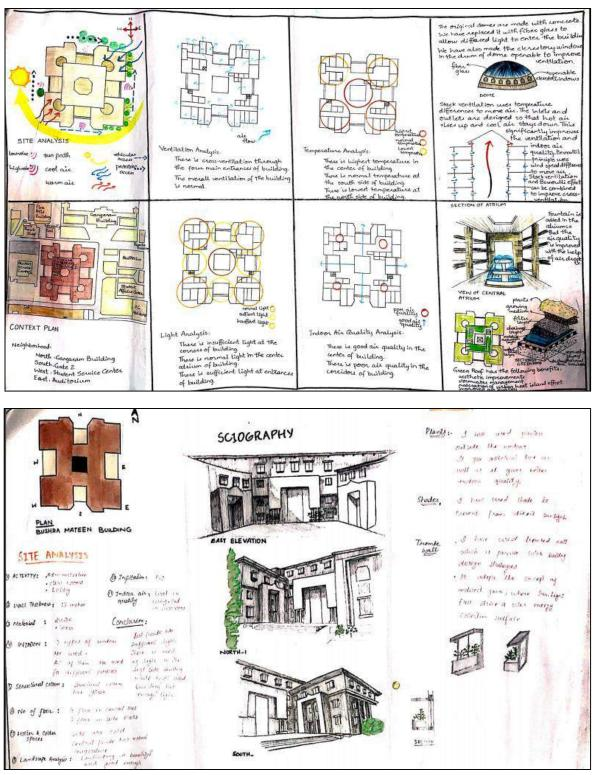
Sustainable development has been in the forefront of debates because of the far reaching effect of climate change on this earth. This is principally due to the activities of industries that pollute the atmosphere and use up non-renewable resources to fuel our growth and development. As a consequence of this, it has become necessary for all major consumers of resources including the building industry to adopt sustainable development measures as a way of prudently using our scarce resources.

#### The project is to propose the Design Strategies and Solutions for the existing built structures of Lahore College for Women University. The focus would be on suggesting multiple design approaches so that the Indoor Air Quality (IAQ) of the built spaces is improved and the overall negative impact of these buildings on environment is minimized.

Students are required to analyze climate on both micro and macro levels and to have a detailed survey of the blocks given to have the idea about design limitations and challenges. Study and consultation of different Sustainable Design Books, so that they can have variety of related material and case studies to analyze, brainstorm and suggest different energy efficient design techniques, is highly recommended. The strategies regarding building envelope, landscaping, shading devices, Lighting analysis, building materials and active design systems will be incorporated.

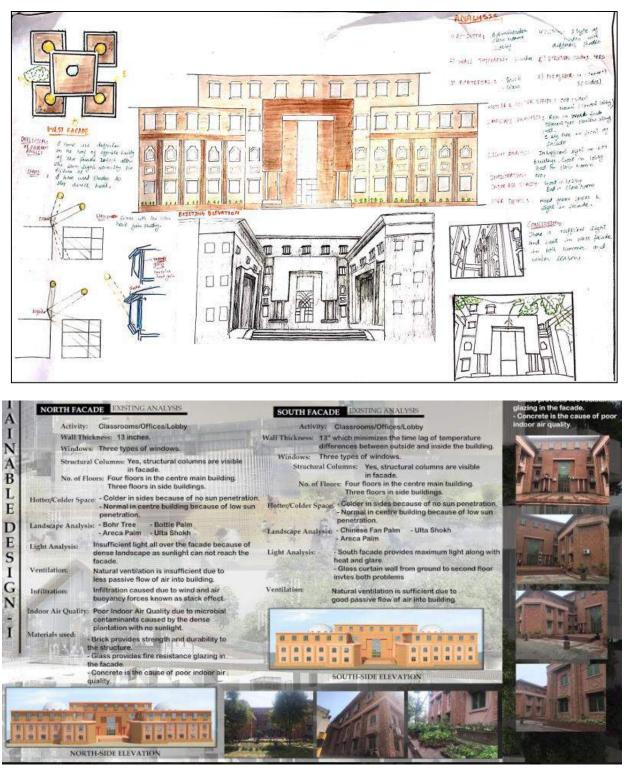


Jail Road, Lahore - Pakistan. Tel: 042-9203801-09 Fax: 042-9203077



CRITICAL ANALYSIS W.R.T. SUSTAINABILITY – BUSHRA MATEEN BUILDING LCWU, JAIL ROAD, LAHORE


Jail Road, Lahore - Pakistan. Tel: 042-9203801-09 Fax: 042-9203077



CRITICAL ANALYSIS W.R.T. SUSTAINABILITY – BUSHRA MATEEN BUILDING LCWU, JAIL ROAD, LAHORE



Jail Road, Lahore - Pakistan. Tel: 042-9203801-09 Fax: 042-9203077




CRITICAL ANALYSIS W.R.T. SUSTAINABILITY – BUSHRA MATEEN BUILDING LCWU, JAIL ROAD, LAHORE



Lahore College for Women University Jail Road, Lahore – Pakistan. Tel: 042-9203801-09 Fax: 042-9203077

## **TOP CATEGORY STUDENT 01**



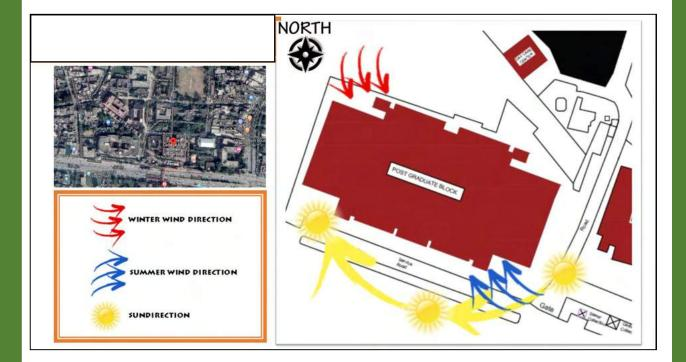


CRITICAL ANALYSIS W.R.T. SUSTAINABILITY - BUSHRA MATEEN BUILDING LCWU, JAIL ROAD, LAHORE



Lahore College for Women University Jail Road, Lahore – Pakistan. Tel: 042-9203801-09 Fax: 042-9203077

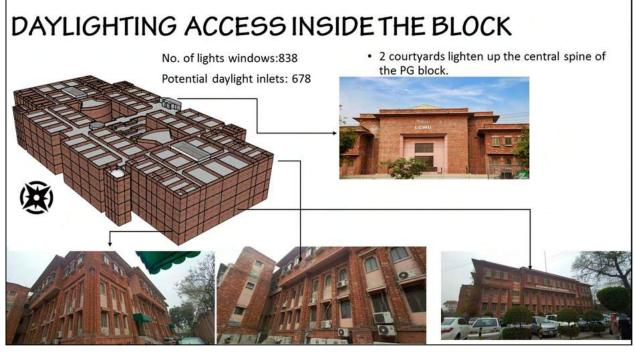




CRITICAL ANALYSIS W.R.T. SUSTAINABILITY - BUSHRA MATEEN BUILDING LCWU, JAIL ROAD, LAHORE







#### CRITICAL ANALYSIS W.R.T. SUSTAINABILITY - POST-GRADUATE BUILDING LCWU, JAIL ROAD, LAHORE







#### **CRITICAL ANALYSIS W.R.T. SUSTAINABILITY - POST-GRADUATE BUILDING** LCWU, JAIL ROAD, LAHORE





#### COURTYARD

Building have two central courtyards, designed on Chahar-Bagh concept. These courtyard serves the air ventilation along with the views to the corridors and classes. Also act as a communal space for students .Small heighted plants and trees are planted along with pathways that is creating a harmony between hardscape and soft cape some pockets are left over as negative space in courtyard

• where poorlylandscape is poorly designed

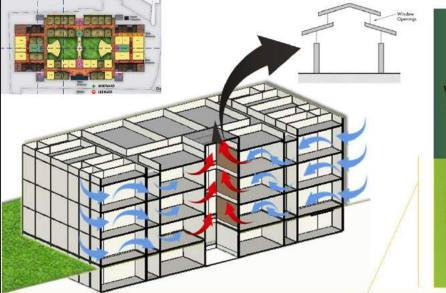




CRITICAL ANALYSIS W.R.T. SUSTAINABILITY - POST-GRADUATE BUILDING LCWU, JAIL ROAD, LAHORE



Jail Road, Lahore - Pakistan. Tel: 042-9203801-09 Fax: 042-9203077



DRAWBACKS Basement has poor ventilation and other floors have some leeward points due to fixed ventilators

#### <u>Recommendations:</u> Use monitors on east and west wing instead of fiber glass. For proper air circulation use moveable ventilators.

#### DRAWBACKS AND RECOMMENDATION REGARDING VENTILATION

#### DRAWBACKS AND RECOMMENDATION REGARDING LANDSCAPE

#### DRAWBACKS:

- All four façade have direct sun heat due to lack of
- Corridors are way long and less airy.
- Courtyards don't have any proper shaded spaces.
- Windows facing direct heat during summers through courtyard.

#### **RECOMMENDATIONS:**

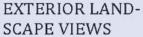
 Techniques include, for example, green roofs and walls which use vegetation on the roofs and facades of buildings to provide cooling in summer and thermal insulation in winter.



CRITICAL ANALYSIS W.R.T. SUSTAINABILITY - POST-GRADUATE BUILDING LCWU, JAIL ROAD, LAHORE



+



The major area of exterior of the building is used for the parking There is no landscape on the main entrance Some trees and plants are planted for aesthetic purpose only Here ,trees are not providing shade to the building and parking

### **RECOMMENDATIONS:**

Side

 The creation of green areas in corridors can be applicable by indoor plants

5

- Green corridors can improve ventilation, allowing for cooler air from outside to penetrate into the more classrooms.
- Shade trees (deciduous) and shaded sitting spaces like pergolas can be used to provide summer shade in courtyards.



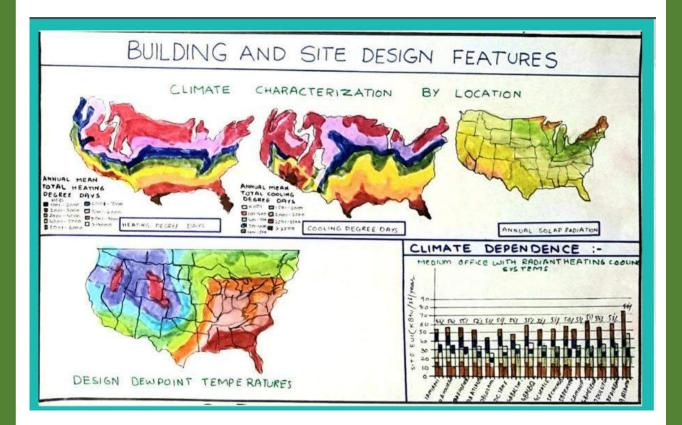
CRITICAL ANALYSIS W.R.T. SUSTAINABILITY - POST-GRADUATE BUILDING LCWU, JAIL ROAD, LAHORE

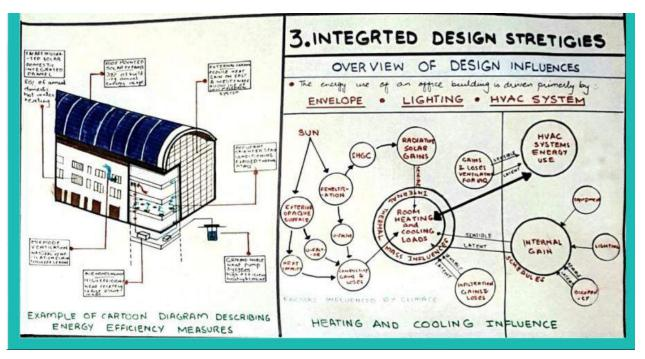




CRITICAL ANALYSIS W.R.T. SUSTAINABILITY - GANGARAM BUILDING LCWU, JAIL ROAD, LAHORE







CRITICAL ANALYSIS W.R.T. SUSTAINABILITY - GANGARAM BUILDING LCWU, JAIL ROAD, LAHORE



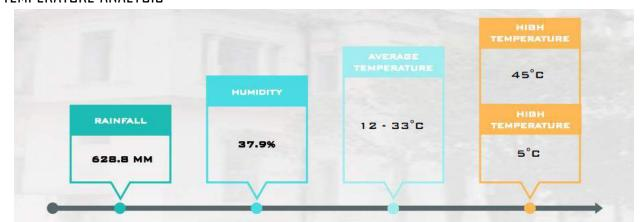
#### MATERIALS STUDY



AND WINDOWS WITH GLASS

CONCRETE PLASTER

#### TEMPERATURE ANALYSIS




#### LANDSCAPE ELEMENTS



**CRITICAL ANALYSIS W.R.T. SUSTAINABILITY - GANGARAM BUILDING** LCWU, JAIL ROAD, LAHORE



Jail Road, Lahore - Pakistan. Tel: 042-9203801-09 Fax: 042-9203077



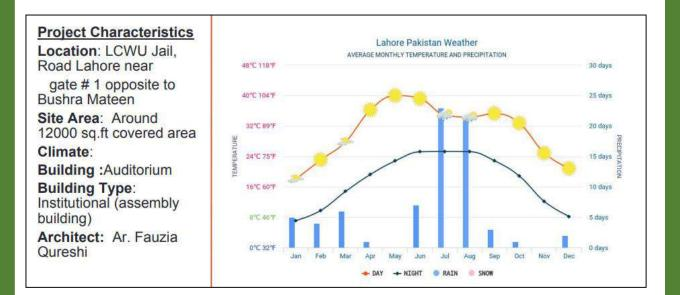
#### SOUTH FACADE

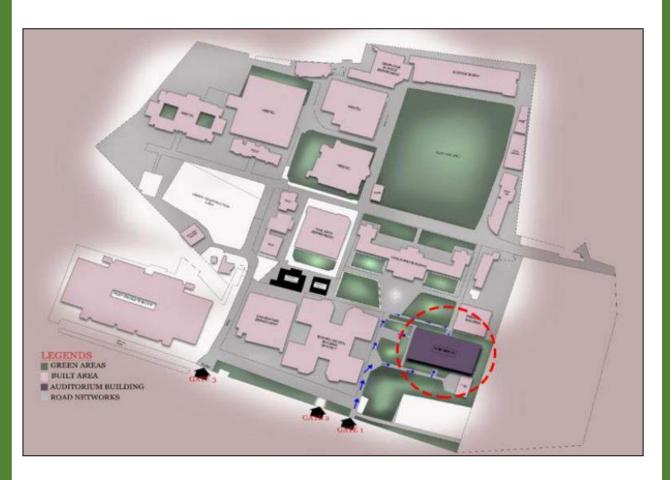
- South Facing
- Extreme Landscape On The Front Facade
- Small Amount Of Sunlight Received From The Front
- Shading Devices On Windows
- Sill Level Height 5'0"
- o No Direct Light Due To Trees
- Lattice Work Above Windows On Arches



CRITICAL ANALYSIS W.R.T. SUSTAINABILITY - GANGARAM BUILDING LCWU, JAIL ROAD, LAHORE







CRITICAL ANALYSIS W.R.T. SUSTAINABILITY- AUDITORIUM BUILDING LCWU, JAIL ROAD, LAHORE



Jail Road, Lahore - Pakistan. Tel: 042-9203801-09 Fax: 042-9203077

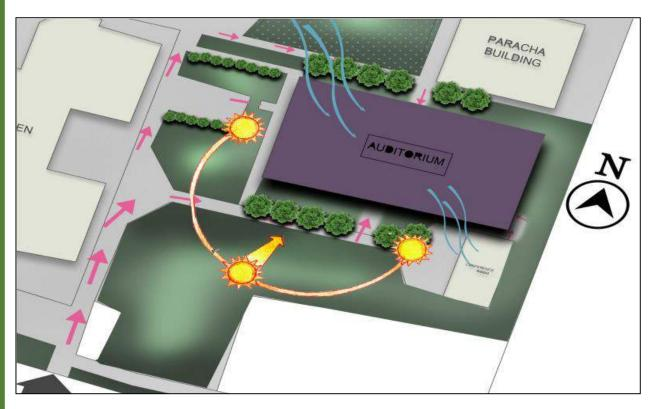
# **Building Analysis**

#### Orientation

Facing: West Facing

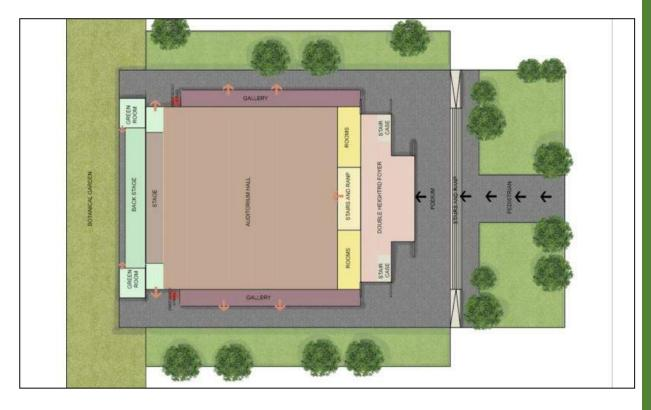
- the primary wind blow from North West to South East
- the building is oriented along east west axis that's why it has maximum explore of sun rays at south and west
- the building opens towards north south and west side making advantage of passive light
- · The exterior is built up of thick wall

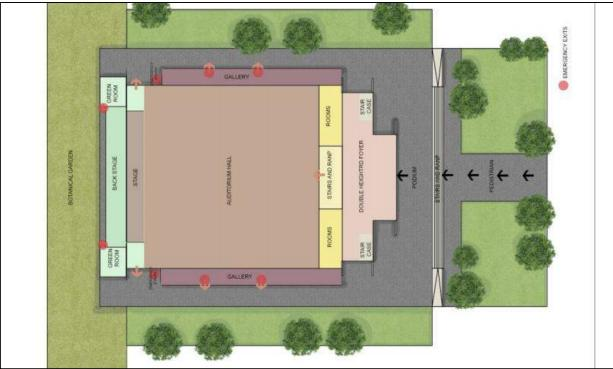




CRITICAL ANALYSIS W.R.T. SUSTAINABILITY- AUDITORIUM BUILDING LCWU, JAIL ROAD, LAHORE



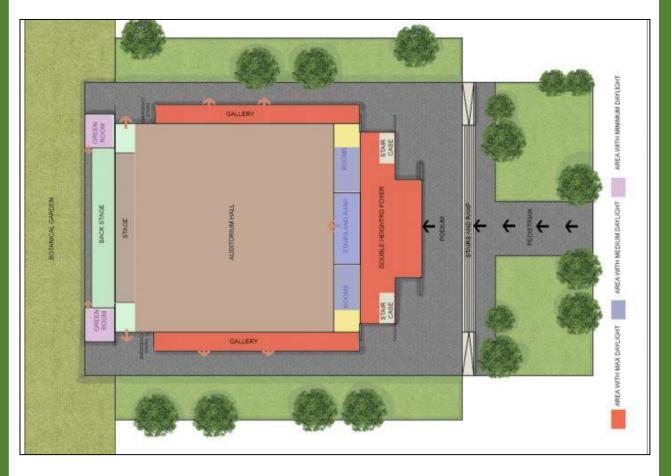




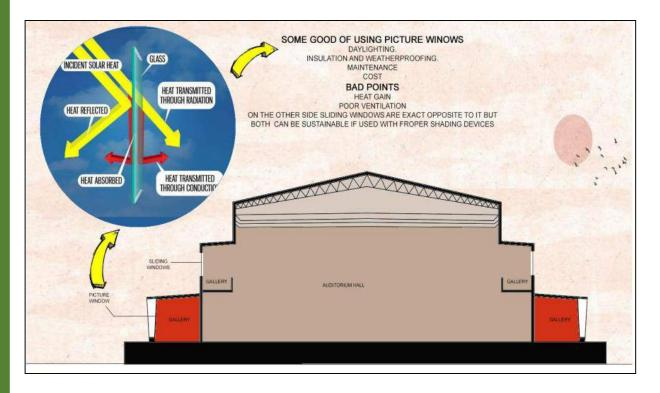
CRITICAL ANALYSIS W.R.T. SUSTAINABILITY- AUDITORIUM BUILDING LCWU, JAIL ROAD, LAHORE

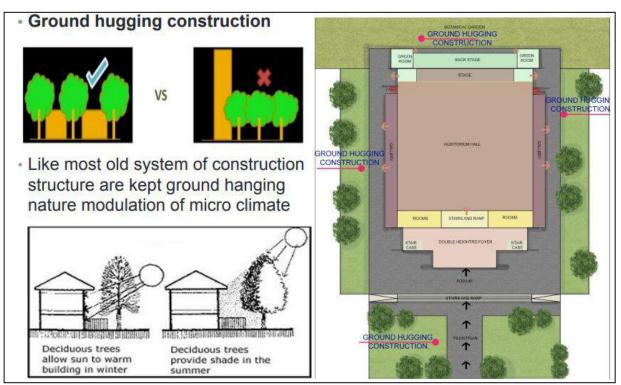















#### Green vegetative roof can be used to cover the area of galleries



Solar panels can be used on the root of auditorium to make it more efficient



Brick jali wall


Instead of using large fixed glass in galleries a mesh type ventilation of bricks can be used for fresh breeze and day light to enter






Jail Road, Lahore - Pakistan. Tel: 042-9203801-09 Fax: 042-9203077

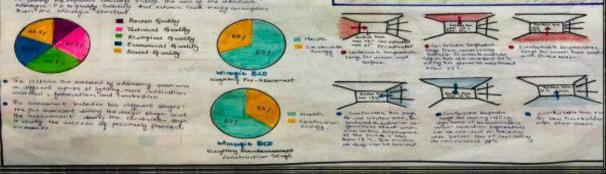




CRITICAL ANALYSIS W.R.T. SUSTAINABILITY – FINE ARTS DEPARTMENT BUILDING LCWU, JAIL ROAD, LAHORE



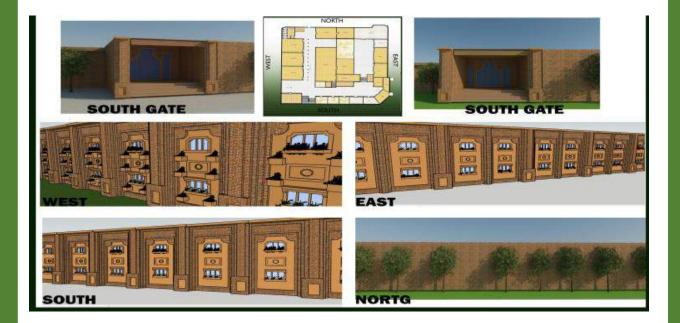






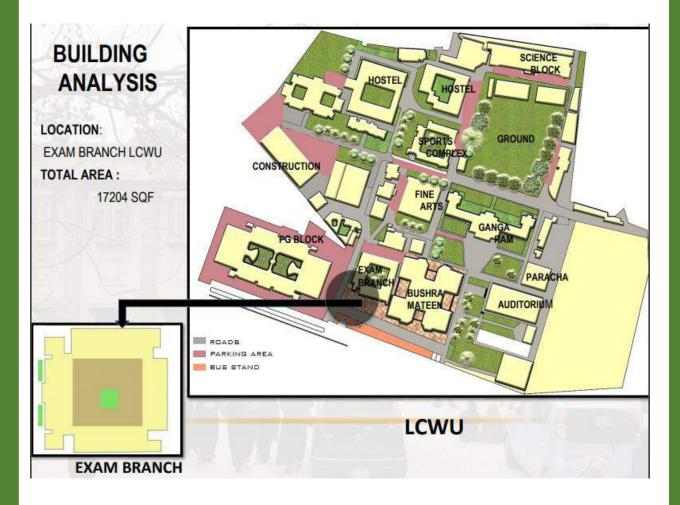
Jail Road, Lahore – Pakistan. Tel: 042-9203801-09 Fax: 042-9203077



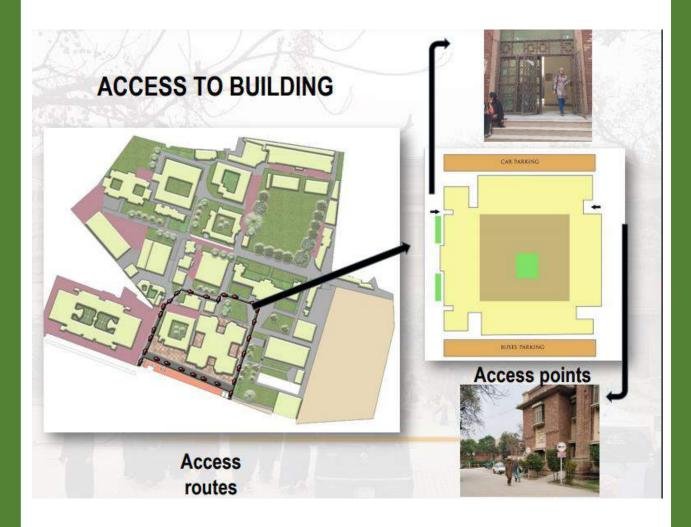


#### CRITICAL ANALYSIS W.R.T. SUSTAINABILITY – FINE ARTS DEPARTMENT BUILDING LCWU, JAIL ROAD, LAHORE















Lahore College for Women University Jail Road, Lahore – Pakistan. Tel: 042-9203801-09 Fax: 042-9203077

## TREES IN COURTYARD

- Saraca asoca (Ashoka tree)
- Canocarpass shrub
- Bauhinia variegta (Kachnar plant)

Major area is hardscaped area with use of trees





- Landscape contributes in making the environment cooler.
- Tree acts as natural shade to the building
- In courtyard trees are provided at west and south direction





Jail Road, Lahore - Pakistan. Tel: 042-9203801-09 Fax: 042-9203077

#### FOR WINDOWS:

#### For windows, there are two solutions:

1. Polycarbonate plastic: Plastic rivals traditional materials for windows and frames, providing competitive energy efficiency, aesthetics, design flexibility and cost criteria. (maximum temperature 130C, mimimum temperature -40C)—the same material used in eyeglasses and known for durability and clarity—is used in windows.

It is Shatter-resistant and lightweight, the plastic product has low thermal conductivity, thus reducing heating and cooling costs though still providing protection against dangerous weather.







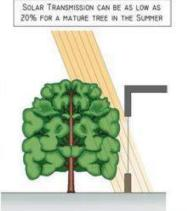
CRITICAL ANALYSIS W.R.T. SUSTAINABILITY – FINE ARTS DEPARTMENT BUILDING LCWU, JAIL ROAD, LAHORE

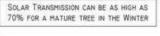


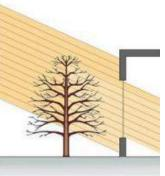
On south side of the building, the best way to achieve shading is through **LANDSCAPING**, by using deciduous trees.

The Environment Protection Department (EPD) Punjab has made a list of 32 **'Pollution Abating Trees**, which belong to the native species of the trees found in the Punjab a couple of decades ago. The EPD has sent the list of the environment-friendly trees to various departments including the Punjab Forest Department to promote the culture of planting tall trees in order to save environment.

• The trees approved by EPD are mostly deciduous.







CRITICAL ANALYSIS W.R.T. SUSTAINABILITY – FINE ARTS DEPARTMENT BUILDING LCWU, JAIL ROAD, LAHORE